NEWCASTLE VESSEL TRAFFIC SERVICE AREA

All vessels proceeding to Newcastle harbour are required to call the Vessel Traffic Services Centre (VTSC) using the call sign "Newcastle VTS" on VHF Channel 9 (or Ch 16 if not reachable on Ch 9), two hours before arriving 10 miles off Nobbys Head lights, and again when 10 miles off Nobbys Head lights to confirm ETA.

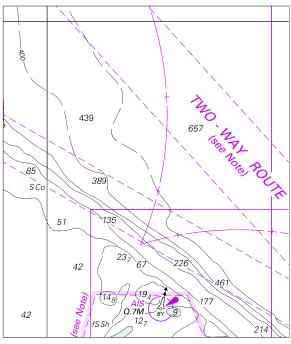
Note for chart Aus 207

To accompany Australian Notice to Mariners 515/2022

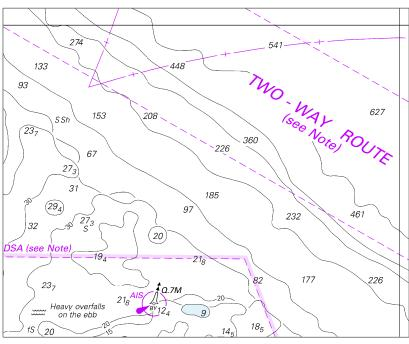
NEWCASTLE VESSEL TRAFFIC SERVICE AREA

All vessels proceeding to Newcastle harbour are required to call the Vessel Traffic Services Centre (VTSC) using the call sign "Newcastle VTS" on VHF Channel 9 (or Ch 16 if not reachable on Ch 9), two hours before arriving 10 miles off Nobbys Head lights, and again when 10 miles off Nobbys Head lights to confirm ETA.

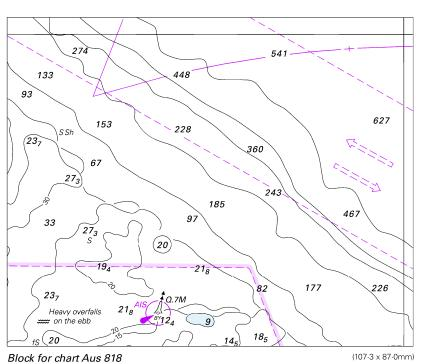
Note for chart Aus 809



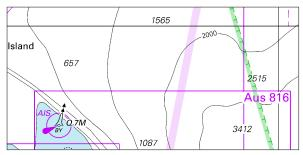
Block for chart Aus 490 $(75.7 \times 87-6mm)$ © Commonwealth of Australia 2022



Block for chart Aus 816 © Commonwealth of Australia 2022



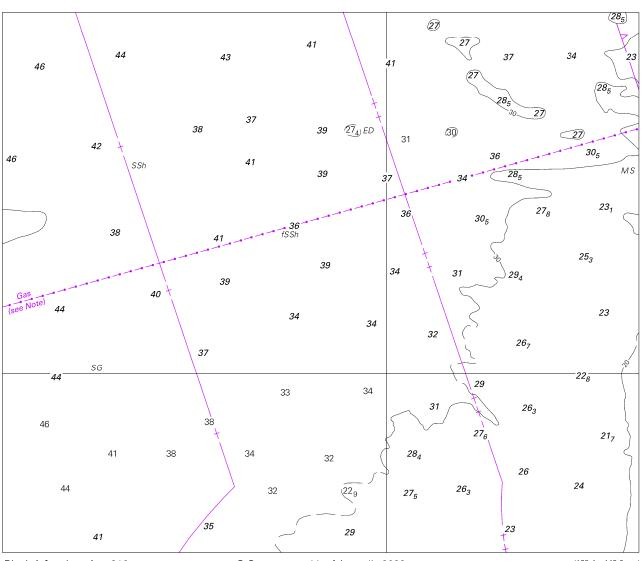
© Commonwealth of Australia 2022



Block for chart Aus 4635

77·2 x 37·7mm)

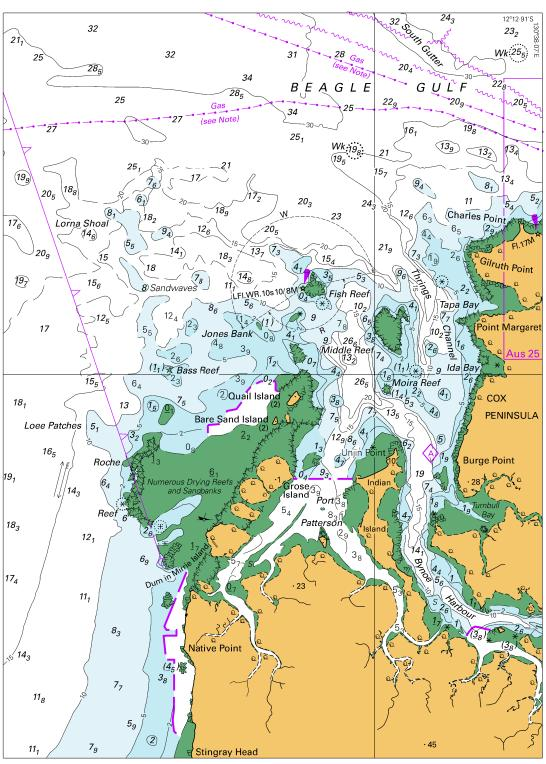
© Commonwealth of Australia 2022



Block A for chart Aus 316

© Commonwealth of Australia 2022

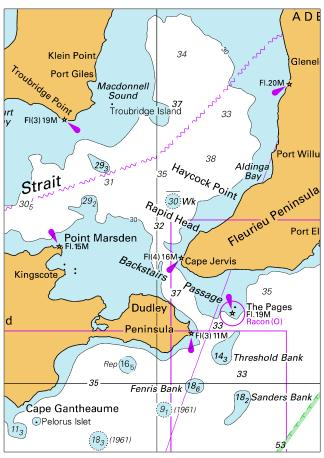
(168-4 x 143-0mm)



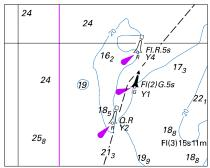
Block B for chart Aus 316

© Commonwealth of Australia 2022

(142-6 x 197-1mm)



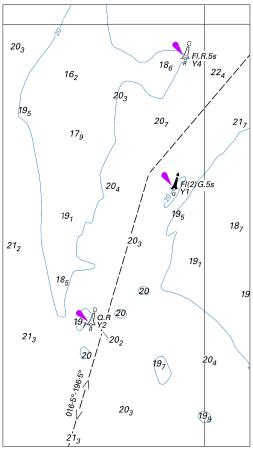
Block for chart Aus 4728 (83-6 \times 117-1 mm) © Commonwealth of Australia 2022



Block A for chart Aus 778

(53-8 x 42-7mm)

© Commonwealth of Australia 2022



Block B for chart Aus 778

(65·4 x 116·7mm)

© Commonwealth of Australia 2022

To accompany Australian Notice to Mariners 526/2022

